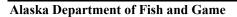
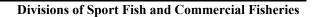
# Fishery Management Plan for the Aleutian Islands State-Waters Sablefish Season, 2024

by

Asia Beder

May 2024







#### **Symbols and Abbreviations**

The following symbols and abbreviations, and others approved for the Système International d'Unités (SI), are used without definition in the following reports by the Divisions of Sport Fish and of Commercial Fisheries: Fishery Manuscripts, Fishery Data Series Reports, Fishery Management Reports, and Special Publications. All others, including deviations from definitions listed below, are noted in the text at first mention, as well as in the titles or footnotes of tables, and in figures or figure captions.

Weights and measures (metric)GeneralMathematics, statisticscentimetercmAlaska Administrativeall standard mathematicaldeciliterdLCodeAAC $signs, symbols and$ gramgall commonly acceptedabbreviationsHAhectarehaabbreviationse.g., Mr., Mrs.,alternate hypothesisHAkilogramkgAM, PM, etc.base of natural logarithmekilometerkmall commonly acceptedcatch per unit effortCPUEliterLprofessional titlese.g., Dr., Ph.D.,coefficient of variationCVmetermat@confidence intervalCImillimetermLat@confidence intervalCImillimetermmcompass directions:correlation coefficienteastE(multiple)RWeights and measures (English)northNcorrelation coefficientcubic feet per secondft $^3$ /ssouthS(simple)rfootftwestWcovariancecovgallongalcopyright©degree (angular)°inchincorporate suffixes:degrees of freedomdfmilenmiComponanyCo.expected valueEnautical milenmiCorporationCorp.greater than>ounceozIncorporatedInc.greater than or equal to $\geq$ pound<
$ \begin{array}{cccccccccccccccccccccccccccccccccccc$
gram g all commonly accepted hectare ha abbreviations hectare ha abbreviations e.g., Mr., Mrs., alternate hypothesis $H_A$ kilogram kg all commonly accepted kilometer km all commonly accepted liter L professional titles e.g., Dr., Ph.D., coefficient of variation CV meter m R.N., etc. common test statistics (F, t, $\chi^2$ , emilliliter mL at @ confidence interval CI millimeter mm compass directions: correlation coefficient east E (multiple) R Weights and measures (English) north N correlation coefficient cubic feet per second ft west W covariance gallon gal copyright © degree (angular) or inch mile mi Company Co. expected value E nautical mile nmi Corporated Inc. greater than or equal to ≥ pound lb Limited Ltd. harvest per unit effort HPUE
hectare ha abbreviations e.g., Mr., Mrs., alternate hypothesis $H_A$ kilogram kg $AM$ , PM, etc. base of natural logarithm $e$ kilometer km all commonly accepted liter $E$ L professional titles e.g., Dr., Ph.D., coefficient of variation $E$ common test statistics $E$ common test statistics $E$ milliliter $E$ mL at $E$ confidence interval $E$ correlation coefficient $E$ millimeter $E$ mm $E$ compass directions: $E$ (multiple) $E$ R $E$ (multiple)
kilogram kg kg all commonly accepted kilometer km all commonly accepted liter L professional titles e.g., Dr., Ph.D., coefficient of variation CV meter m R.N., etc. common test statistics (F, t, $\chi^2$ , emilliliter mL at @ confidence interval CI millimeter mm compass directions: correlation coefficient cubic feet per second ff west W covariance covergallon gal copyright © degree (angular) of inch mile mi Company Co. expected value $E$ nautical mile nmi Corporated lnc. greater than or equal to pound lb Limited Ltd. barvest per unit effort CPUE catched base of natural logarithm $e$ catch per unit effort CPUE catched base of natural logarithm $e$ and $e$ all commonly accepted catch per unit effort $e$ coverificient of variation $e$ coverificient of variation $e$ confidence interval $e$ confidence interval $e$ confidence interval $e$ correlation coefficient $e$ $e$ sat $e$
kilometer km all commonly accepted liter L professional titles e.g., Dr., Ph.D., coefficient of variation CV meter m R.N., etc. common test statistics (F, t, $\chi^2$ , emilliliter mL at @ confidence interval CI millimeter mm compass directions: correlation coefficient east E (multiple) R Weights and measures (English) north N correlation coefficient cubic feet per second ft west W covariance cov gallon gal copyright © degree (angular) of inch in corporate suffixes: degrees of freedom df mile mmi Company Co. expected value E nautical mile nmi Corporated Inc. greater than or equal to pound lb Limited Ltd. harvest per unit effort CPUE catch per unit effort CPUE catch per unit effort CPUE catch profit in catch per unit effort CPUE catch profit in CPUE catch pro
liter L professional titles e.g., Dr., Ph.D., coefficient of variation CV meter m R.N., etc. common test statistics (F, t, $\chi^2$ , emilliliter mL at @ confidence interval CI millimeter mm compass directions: correlation coefficient east E (multiple) R Weights and measures (English) north N correlation coefficient cubic feet per second ft west W covariance cov gallon gal copyright © degree (angular) or inch mile mi Company Co. expected value E nautical mile nmi Corporated Inc. greater than or equal to pound lb Limited Ltd. harvest per unit effort HPUE
meter m R.N., etc. common test statistics (F, t, $\chi^2$ , emilliliter mL at @ confidence interval CI millimeter mm compass directions: correlation coefficient east E (multiple) R Weights and measures (English) north N correlation coefficient cubic feet per second ft west W covariance cover gallon gal copyright © degree (angular) of inch in corporate suffixes: degrees of freedom df mile mi Company Co. expected value E nautical mile nmi Corporated Inc. greater than or equal to pound lb Limited Ltd. harvest per unit effort HPUE
millilitermLat@confidence intervalCImillimetermmcompass directions:correlation coefficientWeights and measures (English)reastE(multiple)Rcubic feet per secondft $^3$ /ssouthS(simple)rfootftwestWcovariancecovgallongalcopyright©degree (angular)°inchincorporate suffixes:degrees of freedomdfmilemiCompanyCo.expected valueEnautical milenmiCorporationCorp.greater than>ounceozIncorporatedInc.greater than or equal to $\geq$ poundlbLimitedLtd.harvest per unit effortHPUE
millimetermmcompass directions:correlation coefficientWeights and measures (English)northNcorrelation coefficientcubic feet per second $ft^3/s$ southS(simple)rfoot $ft$ westWcovariancecovgallongalcopyright©degree (angular)°inchincorporate suffixes:degrees of freedomdfmilemiCompanyCo.expected valueEnautical milenmiCorporationCorp.greater than>ounceozIncorporatedInc.greater than or equal to $\geq$ poundlbLimitedLtd.harvest per unit effortHPUE
$\begin{array}{c ccccccccccccccccccccccccccccccccccc$
Weights and measures (English)northNcorrelation coefficientcubic feet per second $ft^3/s$ southS(simple)rfoot $ft$ westWcovariancecovgallongalcopyright©degree (angular)°inchincorporate suffixes:degrees of freedomdfmilemiCompanyCo.expected value $E$ nautical milenmiCorporationCorp.greater than>ounceozIncorporatedInc.greater than or equal to $\geq$ poundlbLimitedLtd.harvest per unit effortHPUE
cubic feet per second $ft^3/s$ south $S$ (simple) r foot $ft$ west $W$ covariance $cov$ gallon $gal$ copyright $©$ degree (angular) $°$ inch $mi$ corporate suffixes: $degrees$ of freedom $df$ $mile$ $mi$ $Company$ $Co.$ expected value $E$ nautical mile $nmi$ $Corporation$ $Corporation$ $Corporate$ $Solution$ $Solutio$
foot ft west W covariance cov gallon gal copyright © degree (angular) ° inch in corporate suffixes: degrees of freedom df mile mi Company Co. expected value $E$ nautical mile nmi Corporation Corp. greater than > ounce oz Incorporated Inc. greater than or equal to pound lb Limited Ltd. harvest per unit effort HPUE
gallon gal copyright © degree (angular) ° inch in corporate suffixes: degrees of freedom df mile mi Company Co. expected value $E$ nautical mile nmi Corporation Corp. greater than $P$ counce oz Incorporated Inc. greater than or equal to $P$ pound lb Limited Ltd. harvest per unit effort HPUE
inch in corporate suffixes: degree (angular) inch in corporate suffixes: degrees of freedom df mile mi Company Co. expected value $E$ nautical mile nmi Corporation Corp. greater than > ounce oz Incorporated Inc. greater than or equal to pound lb Limited Ltd. harvest per unit effort HPUE
milemiCompanyCo.expected value $E$ nautical milenmiCorporationCorp.greater than>ounceozIncorporatedInc.greater than or equal to $\geq$ poundlbLimitedLtd.harvest per unit effortHPUE
nautical mile     nmi     Corporation     Corp.     greater than     >       ounce     oz     Incorporated     Inc.     greater than or equal to     ≥       pound     lb     Limited     Ltd.     harvest per unit effort     HPUE
ounce     oz     Incorporated     Inc.     greater than or equal to     ≥       pound     lb     Limited     Ltd.     harvest per unit effort     HPUE
pound lb Limited Ltd. harvest per unit effort HPUE
powing in the state of the stat
quart qt District of Columbia D.C. less than <
1
,
5 ( · · )
and the second of the second o
The state of the s
0
· (J
V 1 1 1 1 1 1 1 1 1 1 1 1 1 1 1 1 1 1 1
an atomic symbols producinty of a type if error
(
A trademark TM 11 C1 \ 0
ampere A trademark TM hypothesis when false) β
calorie cal United States second (angular)
calorie cal United States second (angular) " direct current DC (adjective) U.S. standard deviation SD
calorie cal United States second (angular) " direct current DC (adjective) U.S. standard deviation SD hertz Hz United States of standard error SE
calorie cal United States second (angular) " direct current DC (adjective) U.S. standard deviation SD hertz Hz United States of standard error SE horsepower hp America (noun) USA variance
calorie cal United States second (angular) " direct current DC (adjective) U.S. standard deviation SD hertz Hz United States of standard error SE horsepower hp America (noun) USA variance hydrogen ion activity pH U.S.C. United States (negative log of) United States Code sample var
calorie calorie cal United States second (angular) " direct current DC (adjective) U.S. standard deviation SD hertz Hz United States of standard error SE horsepower hp America (noun) USA variance hydrogen ion activity (negative log of)
calorie cal United States second (angular) " direct current DC (adjective) U.S. standard deviation SD hertz Hz United States of standard error SE horsepower hp America (noun) USA variance hydrogen ion activity pH U.S.C. United States (negative log of) Code sample var parts per million ppm U.S. state use two-letter parts per thousand ppt, (a.g. AK, WA)
calorie cal United States second (angular) " direct current DC (adjective) U.S. standard deviation SD hertz Hz United States of standard error SE horsepower hp America (noun) USA variance hydrogen ion activity pH U.S.C. United States population Var (negative log of) Code sample var parts per million ppm U.S. state use two-letter abbreviations (e.g., AK, WA)
calorie cal United States second (angular) " direct current DC (adjective) U.S. standard deviation SD hertz Hz United States of standard error SE horsepower hp America (noun) USA variance hydrogen ion activity pH U.S.C. United States (negative log of) Code sample var parts per million ppm U.S. state use two-letter parts per thousand ppt, (a.g. AK, WA)

# FISHERY MANAGEMENT REPORT NO. 24-16

# FISHERY MANAGEMENT PLAN FOR THE ALEUTIAN ISLANDS STATE-WATERS SABLEFISH SEASON, 2024

by Asia Beder Alaska Department of Fish and Game, Division of Commercial Fisheries, Dutch Harbor

> Alaska Department of Fish and Game Division of Sport Fish, Research and Technical Services 333 Raspberry Road, Anchorage, Alaska, 99518-1565

> > May 2024

This investigation was partially financed by support from Alaska Fisheries Information Network (AKFIN), Task II: Groundfish/Shellfish Fisheries Data collection and Analysis in Alaska under NOAA Cooperative Agreement NA18NMF4370300.

The Fishery Management Reports series was established in 1989 by the Division of Sport Fish for the publication of an overview of management activities and goals in a specific geographic area and became a joint divisional series in 2004 with the Division of Commercial Fisheries. Fishery Management Reports are intended for fishery and other technical professionals, as well as lay persons. Fishery Management Reports are available through the Alaska State Library and on the Internet: <a href="http://www.adfg.alaska.gov/sf/publications/">http://www.adfg.alaska.gov/sf/publications/</a>. This publication has undergone regional peer review.

Product names used in this publication are included for completeness and do not constitute product endorsement. The Alaska Department of Fish and Game does not endorse or recommend any specific company or their products.

Asia Beder, Alaska Department of Fish and Game, Division of Commercial Fisheries, PO Box 920587, Dutch Harbor, AK 99692, USA

This document should be cited as follows:

Beder, A. 2024. Fishery management plan for the Aleutian Islands state-waters sablefish season, 2024. Alaska Department of Fish and Game, Fishery Management Report No. 24-16, Anchorage.

The Alaska Department of Fish and Game (ADF&G) administers all programs and activities free from discrimination based on race, color, national origin, age, sex, religion, marital status, pregnancy, parenthood, or disability. The department administers all programs and activities in compliance with Title VI of the Civil Rights Act of 1964, Section 504 of the Rehabilitation Act of 1973, Title II of the Americans with Disabilities Act (ADA) of 1990, the Age Discrimination Act of 1975, and Title IX of the Education Amendments of 1972.

If you believe you have been discriminated against in any program, activity, or facility please write:

ADF&G ADA Coordinator, P.O. Box 115526, Juneau, AK 99811-5526 U.S. Fish and Wildlife Service, 4401 N. Fairfax Drive, MS 2042, Arlington, VA 22203 Office of Equal Opportunity, U.S. Department of the Interior, 1849 C Street NW MS 5230, Washington DC 20240

The department's ADA Coordinator can be reached via phone at the following numbers: (VOICE) 907-465-6077, (Statewide Telecommunication Device for the Deaf) 1-800-478-3648, (Juneau TDD) 907-465-3646, or (FAX) 907-465-6078

For information on alternative formats and questions on this publication, please contact: ADF&G Division of Sport Fish, Research and Technical Services, 333 Raspberry Road, Anchorage AK 99518 (907) 267-2517

# **TABLE OF CONTENTS**

	Page
LIST OF FIGURES	i
LIST OF APPENDICES	i
ABSTRACT	1
INTRODUCTION	1
Area Description	1
Overview	1
STATE-WATERS SABLEFISH SEASON	1
2024 Guideline Harvest Level	1
Inseason Openings and Closures	2
Vessel Length and Gear Types	2
Buoy Marking Requirements	2
Registration Requirements	2
Logbooks	
Pot Storage and Landing Requirements	3
Coral Habitat Protection Areas During State-Waters Season	3
Steller Sea Lion Closures During State-waters Season	
Bycatch During State-waters Season	3
INSEASON ANNOUNCEMENTS	4
FIGURES	5
APPENDIX A. LIST OF FISHERY CONTACTS BY AGENCY AND LOCATION	7
LIST OF FIGURES	
Figure	Page
Aleutian Islands state-waters sablefish fishery management area	6
LIST OF APPENDICES	
Appendix	Page
A1. List of fishery contacts by agency and location	

#### **ABSTRACT**

The Aleutian Islands state-waters sablefish (*Anoplopoma fimbria*) season is prosecuted in state waters west of Scotch Cap Light (164° 44.72′W longitude and south of Cape Sarichef 54° 36′N latitude). Legal gear for the state-waters season include pot, longline, jig, and hand troll. The 2024 season guideline harvest level is 2,706,000 pounds, which is 5% of the combined estimated sablefish acceptable biological catch for the federal Bering Sea and Aleutian Islands Subareas. Vessels participating in the federal Individual Fishing Quota (IFQ) or Community Development Quota (CDQ) sablefish fisheries may participate in the state-waters sablefish fishery. Harvest inside state waters by IFQ and CDQ holders accrues towards the state-waters GHL and towards the permit holders IFQ/CDQ quota.

Keywords: Sablefish, Anoplopoma fimbria, guideline harvest level, state-waters season, Bering Sea-Aleutian

Islands

## INTRODUCTION

#### AREA DESCRIPTION

The State of Alaska's Bering Sea-Aleutian Islands (BSAI) Area for groundfish management consists of all state waters of Alaska (0–3 nmi) in the Bering Sea and a portion of the North Pacific Ocean adjacent to the Aleutian Islands west of 170°W long. The South Alaska Peninsula (SAP) groundfish registration area consists of all waters between a line extending 135° southeast from Kupreanof Point (lat 55°33.98′N, long 159°35.88′W) and long 170°W near western Chuginadak Island.

The Aleutian Islands District consists of all state waters of Alaska in the BSAI Area south of the latitude of Cape Sarichef (54°36′N lat). The Western District of the SAP Area consists of all state waters of Alaska west of the longitude of Scotch Cap Light at 164° 44.72′W long. The Aleutian Islands (AI) state-waters sablefish fishery consists of all state waters in both the Western District of the SAP Area and the Aleutian Islands District of the BSAI Area (Figure 1).

#### **OVERVIEW**

The AI sablefish (*Anoplopoma fimbria*) state-waters season is an open-access fishery managed exclusively by Alaska Department of Fish and Game (ADF&G) under the *Aleutian Islands District* and Western District of the South Alaska Peninsula Area Sablefish Management Plan, 5 AAC 28.640. The purpose of this document is to provide summary fishery management information for the 2024 AI state-waters sablefish season.

## STATE-WATERS SABLEFISH SEASON

The AI state-waters sablefish fishery is guided by 5 AAC 28.640, the *Aleutian Islands District and Western District of the South Alaska Peninsula Area Sablefish Management Plan*. The following regulations are in effect for the 2024 season.

#### 2024 GUIDELINE HARVEST LEVEL

The guideline harvest level (GHL) for the 2024 AI state-waters sablefish season is 2,706,000 pounds, which is 5% of the combined estimated acceptable biological catch of sablefish in the federal Bering Sea and Aleutian Islands subareas.

#### **INSEASON OPENINGS AND CLOSURES**

The AI state-waters sablefish season will open concurrently with the adjacent federal individual fishing quota (IFQ) sablefish season. The state-waters season will close when the GHL is achieved or concurrently with the adjacent IFQ sablefish season, whichever occurs first.

At the time of closure, all longline and jig gear must be fully out of the water. All groundfish pots must be empty and in storage condition with all bait and bait containers removed, and doors secured fully open at the time of the closure. Harvesters are not permitted to pull pots after the time of the closure until their final delivery has been completed.

#### VESSEL LENGTH AND GEAR TYPES

There are no vessel length restrictions for the AI state-waters sablefish fishery; however, sablefish may be taken only with pots, longlines, mechanical jigging machines, and hand troll gear. Pot gear may be longlined in the Aleutian Islands and Western Districts. Vessels may use pot and longline gear concurrently and dual target Pacific halibut (*Hippoglossus stenolepis*).

During the state-waters season, groundfish pots of any size may be used to take sablefish, although pot gear individual tunnel eye openings must be 36 inches in perimeter or less (5 AAC 28.050(e)). All pots must be equipped with a biodegradable escape mechanism (5 AAC 39.145), located on a sidewall, and placed within 6 inches of the bottom of the pot leaving an opening 18 inches or greater in length that must be laced, sewn, or secured together by a single length of untreated 100% cotton biodegradable twine no larger than 30 thread count.

## **BUOY MARKING REQUIREMENTS**

Buoys attached to groundfish gear must be marked with the permanent ADF&G vessel number that corresponds with the ADF&G vessel number operating that gear (5 AAC 28.050(b)). The buoy containing the 5-digit ADF&G number may not be marked with any additional numbers; however, symbols and letters are acceptable on this buoy. Trailer buoys used to mark ownership or string sequence may be marked with any desired numbers, symbols, or letters.

Each end of the groundfish pot longline must have a buoy attached and each buoy must be marked with the permanent ADF&G vessel number of the vessel operating the longlined groundfish pot gear. Each buoy must have the letters LP to designate the gear as longlined groundfish pot gear and each buoy may bear only the number of the vessel operating the gear. Numbers and letters must be marked on the top one-half of each buoy in numbers and letters that are at least 4 inches high, ½ inch wide, and in a color that contrasts with the color of each buoy. All buoy markings must be visible on the buoys above the water's surface when the buoys are attached to the longline groundfish pot gear.

# **REGISTRATION REQUIREMENTS**

All vessels harvesting sablefish in state waters, including those participating in the federal IFQ or Community Development Quota (CDQ) sablefish fisheries, must register with ADF&G prior to participating in the AI state-waters sablefish season. Registrations may be obtained at ADF&G offices in Dutch Harbor and Kodiak. Harvesters must possess a 2024 Commercial Fisheries Entry Commission (CFEC) interim use statewide sablefish permit card for pot gear, longline gear, mechanical jigging machines, hand troll, or fixed gear pot & longline prior to registration. Contact information for ADF&G offices and CFEC is listed in Appendix A1.

#### LOGBOOKS

ADF&G will manage the AI state-waters sablefish season using fish ticket data and logbooks. Harvesters will be required to maintain an accurate logbook of all fishing operations for each type of gear used. Harvesters must report date, specific fishing locations of harvest by latitude and longitude, type and number of gear, average depth, hours fished, and round weight of sablefish retained and discarded on their logbooks. A copy of each logbook page must be submitted to the department within 7 days of each landing. In the absence of reliable logbook data, ADF&G will adopt conservative management measures which may result in a loss of fishing opportunity.

## POT STORAGE AND LANDING REQUIREMENTS

Following closure of the AI state-waters sablefish season, groundfish pots may be stored with all bait and bait containers removed and doors secured fully open in waters greater than 25 fathoms for a maximum of 7 days. After 7 days, groundfish pots must be removed from the water or in storage condition in waters 25 fathoms or less. Contact NOAA Fisheries Enforcement (Appendix A1) regarding gear storage in federal waters.

Vessels participating in the AI state-waters sablefish season must deliver their catch within 72 hours after a season closure. Vessels may have sablefish onboard after the 72-hour period following a closure only when the vessel has been delayed due to extraordinary circumstances, and the vessel operator has contacted an ADF&G representative within 72 hours following the closure to be granted additional time.

#### CORAL HABITAT PROTECTION AREAS DURING STATE-WATERS SEASON

During the 2024 AI state-waters sablefish season, current Aleutian Islands coral habitat protection areas will be in effect and are available from National Marine Fisheries Service (NMFS) offices in Alaska. Aleutian Islands coral habitat protection areas can be found in Table 23 from Title 50, Part 679 of the Code of Federal Regulations (CFR).<sup>1</sup>

# STELLER SEA LION CLOSURES DURING STATE-WATERS SEASON

During the 2024 AI state-waters sablefish season, current federal Steller sea lion no-transit areas will be in effect. Descriptions of closures in effect during a state-waters season and their coordinates can be found in Table 12 of Title 50, Part 679 of the CFR.<sup>1</sup>

#### BYCATCH DURING STATE-WATERS SEASON

During the state-waters sablefish season, ADF&G adopts NMFS maximum retainable bycatch allowances applicable in the adjacent exclusive economic zone (EEZ) for species not actively managed by the State of Alaska. For groundfish species without a specified bycatch limit, up to 20% by weight of sablefish onboard the vessel may be retained. State-managed black rockfish (*Sebastes melanops*) and dark rockfish (*S. ciliatus*) may only be retained up to 20% by weight of sablefish onboard the vessel. Federal BSAI retainable bycatch percentages are located in Table 11 of Title 50, Part 679 of the CFR.<sup>1</sup>

<sup>&</sup>lt;sup>1</sup> The Code of Federal Regulations is available at <a href="https://www.ecfr.gov/current/title-50/chapter-VI/part-679">https://www.ecfr.gov/current/title-50/chapter-VI/part-679</a> (accessed October 11, 2023).

Sablefish bycatch is not allowed prior to or after the directed fishery. Sablefish may be taken as bycatch in state waters of the Aleutian Islands District and the Western District of the South Alaska Peninsula Area when the directed state-waters fishery is open. Sablefish bycatch by vessels not validly registered for the directed fishery may not exceed 1% by weight of the directed groundfish species and directed halibut on board, except groundfish vessels operating pelagic trawl gear inside state waters shall retain all sablefish taken during a fishing trip from January 1 through December 31, 2024. All proceeds from the sale of sablefish by pelagic trawl gear vessels, in excess of 1% by weight of the directed groundfish species onboard, shall be surrendered to the state. All vessels retaining sablefish, even as bycatch species, must obtain a 2024 interim-use permit card for sablefish from CFEC.

#### INSEASON ANNOUNCEMENTS

All inseason management actions during the state-waters season will be distributed via the ADF&G advisory announcement system (<a href="https://www.adfg.alaska.gov/index.cfm?adfg=cfnews.main">https://www.adfg.alaska.gov/index.cfm?adfg=cfnews.main</a>) relayed through participating processors, and communicated to the fleet. ADF&G will make every effort to provide sufficient time for harvesters to configure gear for storage or to place gear onboard before a closure; however, the potential exists for short advance notice of a closure.

Non-confidential harvest updates are available inseason on the ADF&G website at <a href="https://www.adfg.alaska.gov/index.cfm?adfg=commercialbyareaaleutianislands.groundfish#harvest">https://www.adfg.alaska.gov/index.cfm?adfg=commercialbyareaaleutianislands.groundfish#harvest</a> or by contacting ADF&G.

# **FIGURES**

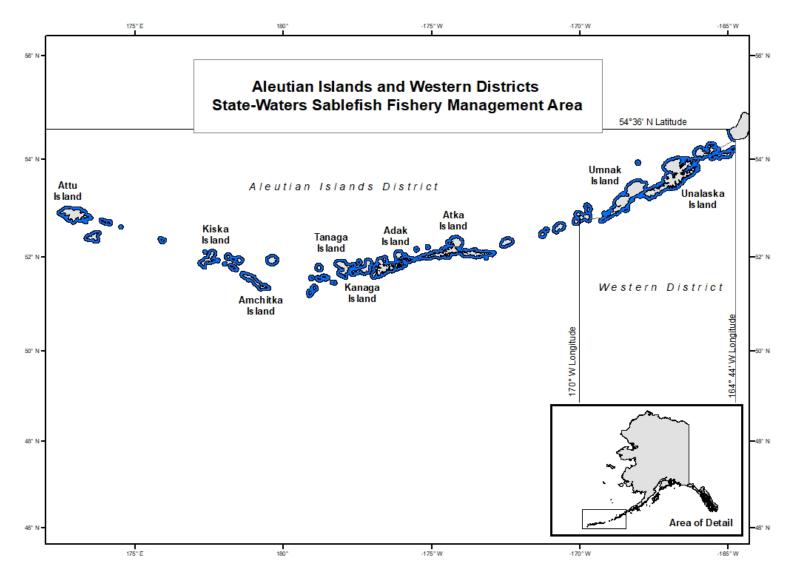


Figure 1.-Aleutian Islands state-waters sablefish fishery management area.



Alaska Department of Fish and Game		website: http://www.adfg.alaska.gov/
<u>Dutch Harbor Office</u>		
Mail Address:	Physical Address:	Phone: (907) 581-1239 Cell: (907) 512-7234
P.O. Box 920587	2315 Airport Beach Road	Fax: (907) 581-1572
Dutch Harbor, Alaska 99692	2nd floor, Suite 207	E-mail: dfg.dutchharbor@alaska.gov
	Dutch Harbor, Alaska	Dispatch: #1234
Ethan Nichols, Bering Sea-Aleutian Islands Area Management Biologist		E-mail: ethan.nichols@alaska.gov
Asia Beder, Bering Sea-Aleutian Islands Asst. Area Management Biologist		E-mail: asia.beder@alaska.gov
Kodiak Office		
Mail Address:	Physical Address:	Phone: (907) 486-1840
351 Research Court	351 Research Court	Fax: (907) 486-1824
Kodiak, Alaska 99615	Kodiak, Alaska	
Mark Stichert, Regional Groundfish Management Biologist		E-mail: mark.stichert@alaska.gov
Nat Nichols, Kodiak, Chignik, Alaska Peninsula Area Management Biologist		E-mail: nathaniel.nichols@alaska.gov
Cassie Whiteside, Kodiak, Chignik, Alaska Peninsula Asst. Area Management Biologist		E-mail: cassandra.whiteside@alaska.gov
Alaska Wildlife Troopers		website: <a href="https://dps.alaska.gov/AWT/Home">https://dps.alaska.gov/AWT/Home</a>
<u>Dutch Harbor Office</u>		
Mail Address:	Physical Address:	
P.O. Box 920848	2315 Airport Beach Road, Suite 101	Phone: (907) 581-1432
Dutch Harbor, Alaska 99692	Dutch Harbor, Alaska	Fax: (907) 581-1407
Jeremiah Baum: Post Sergeant		E-mail: jeremiah.baum@alaska.gov
<b>Commercial Fisheries Entry Commission (CF</b>	,	website: <a href="http://www.cfec.state.ak.us/">http://www.cfec.state.ak.us/</a>
Mail Address:	Physical Address:	
P.O. Box 110302,	8800 Glacier Highway #109	Phone: (907) 789-6150
Juneau, Alaska 99811-0302	Juneau, Alaska	Fax: (907) 789-6170
National Marine Fisheries Service – Alaska R	egion	website: <a href="http://www.alaskafisheries.noaa.gov/">http://www.alaskafisheries.noaa.gov/</a>
Sustainable Fisheries Division		
Krista Milani, Dutch Harbor Office		Phone: (907) 581-2062
Mary Furuness, Juneau Office		Phone: (907) 586-7447
NOAA Fisheries Enforcement		
Dutch Harbor Office		Phone: (907) 581-2061
Anchorage Office		Phone: (907) 586-7225
NOAA Observer Program		71 (007) 704 7040
Dutch Harbor Office		Phone: (907) 581-2060
Seattle Office		Phone: (206) 526-4195

 $\infty$